

2008 NATIONAL CONGRESS OF THE AUSTRALIAN COUNCIL FOR NEW URBANISM

6th - 9th February, 2008

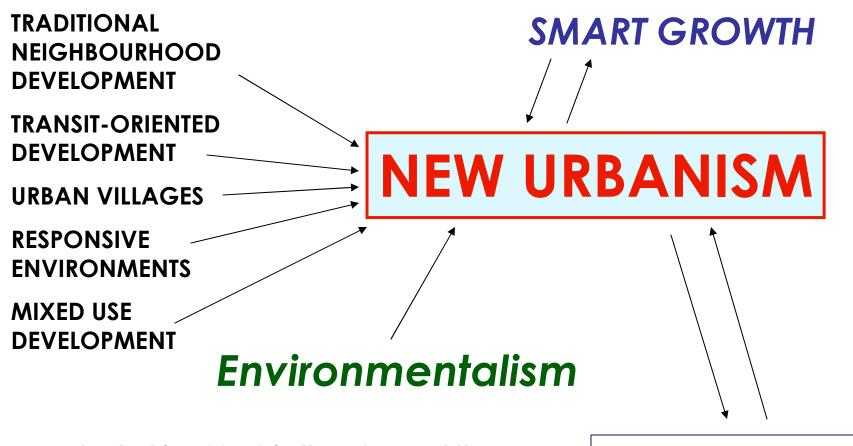


Australian New Urbanism Principles, Practices, Examples, and Genesis

Chip Kaufman, Ecologically Sustainable Design Pty Ltd (ESD), Melbourne



Origins of New Urbanism



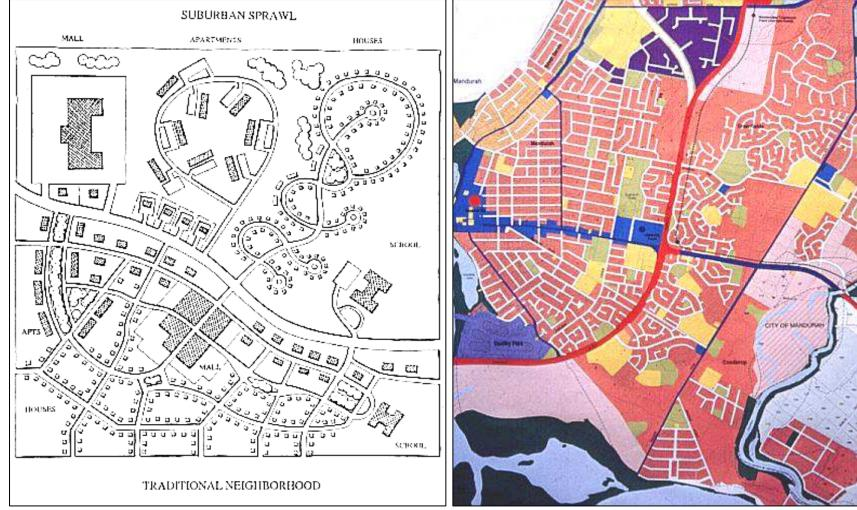
Term adopted in 1991-2 in the USA, and the Congress for the New Urbanism (CNU) was established as an alliance of like-minded professionals. First CNU Congress held in 1992.

SUSTAINABLE URBANISM

Contents of Chip's Presentation

- Genesis of NU, its rising momentum, and Australian Involvement
- NU defined, by comparing to Sprawl, with case studies
 - Segregated versus Mixed Uses
 - Residential
 - Employment
 - Movement Efficiency, Safety and Amenity
 - Mixed-Use Centres vs Private Enclosed Shopping Centres
 - Physical Health and Social Well-being
 - Town and Neighbourhood Structuring
- **Enquiry by Design Processes**
- Optimising Urban Structure for Urban Centres, Movement, and Public Transport, with case studies

Community, Environment, Economics Self-evident Common Sense Sprawl versus New Urbanism



Cartoon courtesy of Lizz Plater-Zyberk

Mandurah, WA

What is New Urbanism

Initially A Reaction to Sprawl

Now a Basis for Sustainable Urban Management & Smart Growth, and

A Design Basis for Addressing Physical Health and Social Well-being, and

A Design Basis for addressing Climate Change and Peak Oil

But NU has failed thus far to fully demonstrate its worth to Autralia.



An Unauthorised NU Genesis,

including Australia's Involvement Timeline of New Urbanism, www.cnu.org

1980's: Spontaneous reaction to Sprawl, in US, England and Australia

Responsive Environments...Murrain et al at Oxford Seaside, Florida

- **Delivered Community**
- Unleashed pent-up demand
- Massively profitable and newsworthy
- Out of reach of Sprawl regulations
- Coding for local vernacular, climate, materials
- Little but dazzling mixed-use centre on highway



Wendy Morris goes to Oxford, taught by Paul Murrain

1989: Folsom Lecture by Andres, epiphany for Chip, elevation of Peter Calthorpe, Chip becomes DPZ West Coast Office

1991: Chip meets Wendy and Murrain at McKean Street in Melbourne, VicCode I launch, design workshops, NU seeds begin to sprout in Oz


1991: Southport Charrette, Sacramento: hatched by Chip for DPZ, with Calthorpe, Stef Polyzoides, and guests Morris and Murrain, plus Peter Katz...seminal meeting over dinner, to hatch 'New Urbanism' as a movement during that charrette

1992 Cranbourne Charrette (led by CK) and Bayside Charrette (led by Murrain) - first two charrettes - applying New Urbanist principles to both an urban extension and growth corridor, and then an urban infill site.

1993/4 CNU I in Alexandria USA: Morris, Murrain, Dover, Poticha, and Chip

1994.... 'The New Urbanism - towards an Architecture of Community' by Peter Katz, published in USA.






1994: Chip moves to Melbourne, founds ESD, Kennett elected, Wendy begins working with Chip, and soon leaves State Government

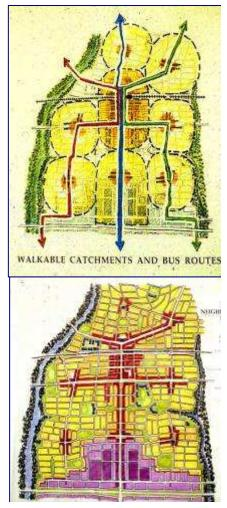
1995: The CNU Charter finalised and signed at CNU IV at Charleston, USA. The usual Australian and Pommie suspects attend.

1996: Queensland DTISB published ESD's Mixed Use Development - New Designs for New Livelihoods ('The Primer').

1997: WA Government publishes Liveable Neighbourhoods Code, as an optional code for urban extensions. WA already taking a strong lead in the move away from sprawl, with several projects already under construction, including Ellenbrook. 2001 CNU Charter Award for LN

2000: The book 'Charter of the New Urbanism' published in USA by CNU, to explain the 27 Charter principles.





2001: First Australian and New Zealand New Urbanism Congress in Melbourne, over four days with 400 attendees.


2003: Centre for Transit-Oriented Development and Reconnecting America set up, and Shelley Poticha takes the healm.

2005: The Second Australian New Urbanism Congress in Sydney, and publication of the first edition of 'Australian New Urbanism - A Guide To Projects'.

2006: Hurricane Katrina devastates Louisiana and Mississippi, Duany leads 11 simultaneous charrettes with massive voluntary team, to re-plan Mississippi Coast (see Victor Dover's Presentation)

2006: WA Projects Bus Tour, and publication of the second edition of 'Australian New Urbanism - A Guide To Projects'.

2008....Third Australian Congress for New Urbanism Congress in Brisbane, Australian Council for New Urbanism incorporated. Proceeds to fund uploading NU Projects book to www.acnu.org.



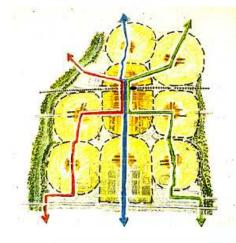
A city's purpose is to maximise exchange with minimum effort. ...David Engwitch

Mixing Uses





TOWN AND NEIGHBOURHOOD STRUCTURE



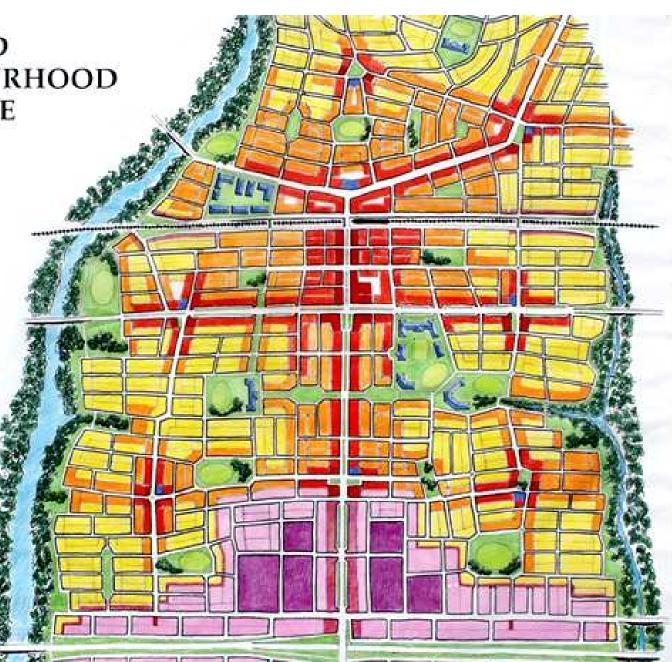
Optimised Movement Network

Compatibly mixing most land uses in close proximity

Protecting heritage & environmental assets

Providing for parklands

Solar lot orientation





Mixed Use with Compatible Use Transitions





Residential



Ecologically Sustainable Design Pty Ltd, Melbourne



Lower density residential and its relationship to the street





5 --- THE AUSTRALIAN www.news.com.au Wednesday July 5 2000 THE NATION rk More than a third ment in a of us going it alone e years ago, n't give up Point. south

neasure merand ial

mmunity.

gs,"he

MICHELLE GUNN

Social affairs write

People without partners

than men. The bureau found men without partners do not

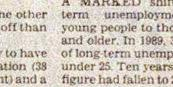
employees were trade union members, down from 40 percent in 1992.

r unem- IN 1998, 52 per cent of marcent and riages were between people of different birthplace groups (up andare n a low from 39 per cent in 1974).

er men.

A MARKED shift in longhe other term unemployment from off than young people to those aged 35 and older. In 1989, 33 per cent of long-term unemployed were under 25. Ten years later, that

nt) and a figure had fallen to 25 per cent. At the same time the her cent







Active frontages to parks and streets...where are the garages?

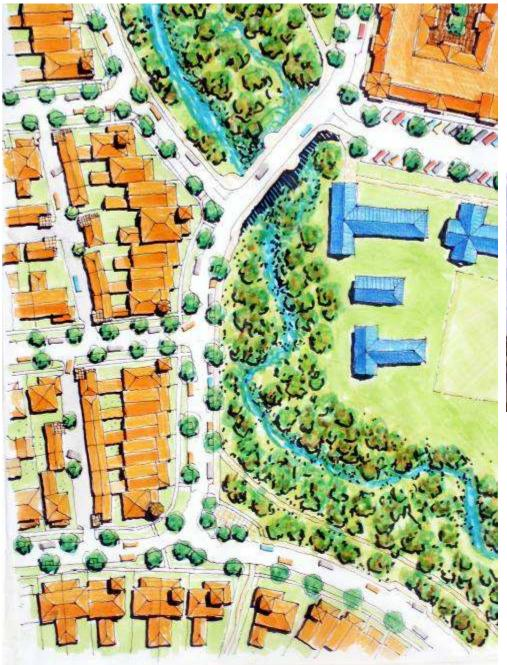
Fairview Village, Portland Oregon

Tullimbar Village, NSW





Markham, Toronto, Ontario



Tullimbar Village (partial plan), ESD urban designers

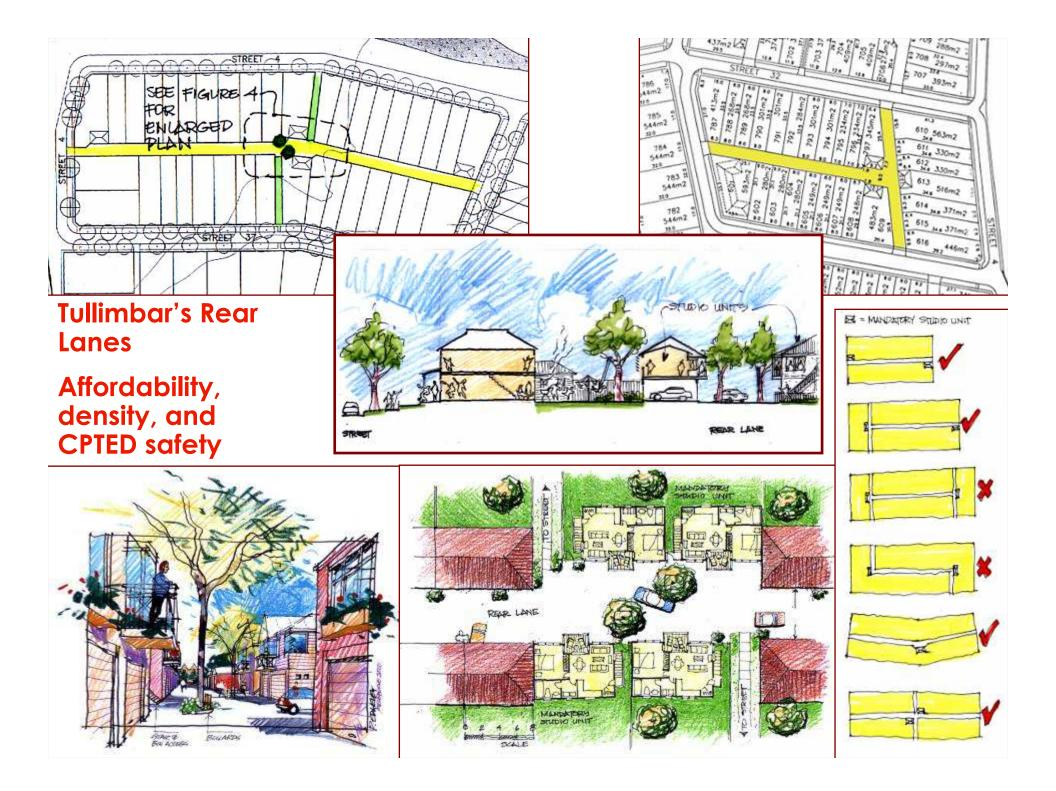
Studio Units on rear lanes

Seaside, Coolum, Qld









Open Space inspires Density



Density inspires Open Space

Employment



Ecologically Sustainable Design Pty Ltd, Melbourne




"No urban area will prosper unless it attracts those who can choose to live wherever they wish."

Johnathon Barnett

"Unless our ambition is to be a lowwage developing nation, high urban amenity is a basic."

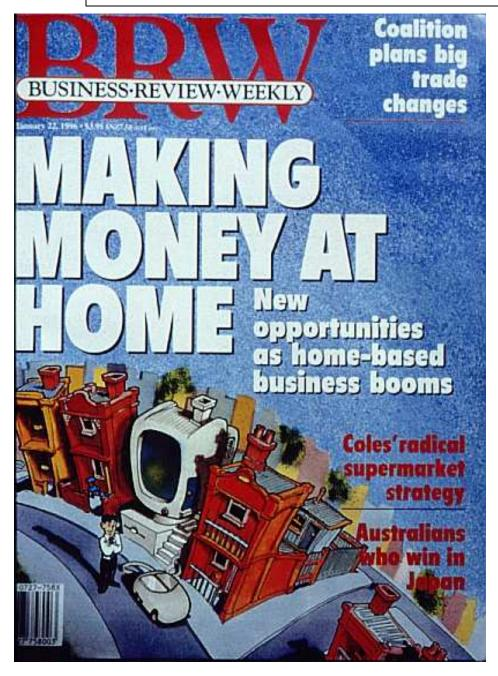
Australian Urban Futures Research Program

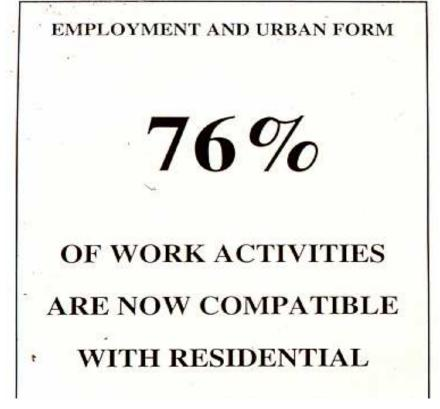






More people working from home

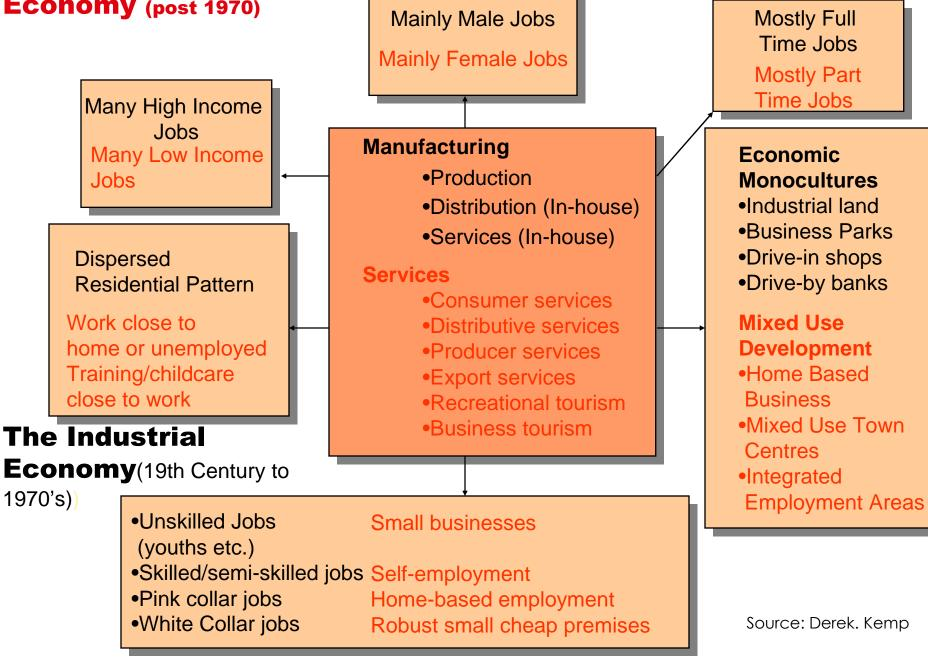




Derek Kemp, 1995

Cost Efficiencies, no commute Need for compatability with household Cabin Fever Support Services

The Post-industrial Economy (post 1970)



Urban Centres



Ecologically Sustainable Design Pty Ltd, Melbourne



Retail Trends

Average length of visits to US enclosed shopping malls declined from 49 minutes in 1987 to 29 minutes in 1995.

Therefore, conventional approach of high specialty retail rents crosssubsidising low supermarket/DDS is under stress.

Enclosed shopping centres need to remodel every 7 yeas on average, and to expand their catchments to fund these improvements.

...Mike Cullen, Patrick Partners, Sydney



SPECIAL FEATURE WHERE EXECUTIVES RECHARGE THEIR BATTENES Mortimer's vision to cut **BUSINESS·REVIEW·WEEKLY** red tape \$3.95 SN27 50 JOST | **Shopping centres** overvalued by 35% – retail association chief Lessons from retailers who can stand the heat

Town Centre Form, walkability and community



Car-orientated shopping centre



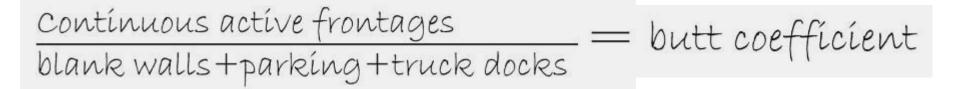
Pedestrian-based town centre 5 times as many non-retail jobs (Mike Cullen, Patrick Partners, Sydney)







Just like humans, every building has a "face" and a "butt". Building "faces" are the good things like interesting shop windows. Building "butts" are the loading docs, blank walls, and large boring car parks. 'Courteous' buildings put their faces to the public realm, not their butts.

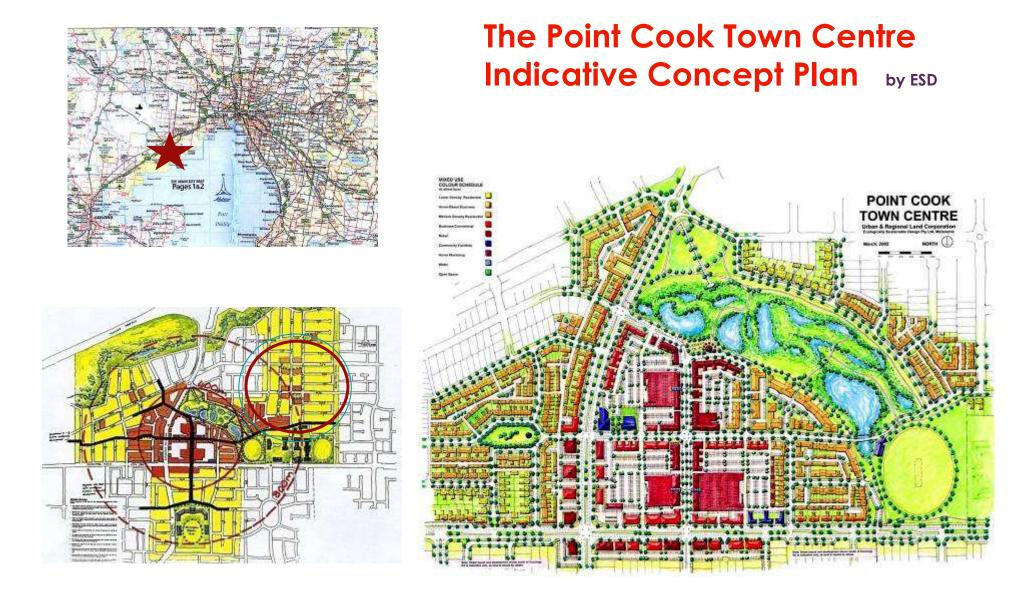


The dashed yellow and red lines on the photos below show 'building butts', facing out on the left, and courteously facing into rear lanes on the right. Both types of centres can have large supermarkets, department stores, and so forth.



Enclosed private shopping centre - very high butt co-efficient

Mixed-Use public town centre - very low butt co-efficient



Multi-storey, main street-based centre concept of around 25,000 sqm retail, and 15,000 commercial, with community facilities, live-works and housing. Boardwalk Boulevard and Dunnings Rd designed as Integrator Arterials.

Walker Corp constructing Point Cook Town Centre as joint venture partner with VicUrban

in response to ESD Indicative Plan and Design Brief

Don't miss Walker Corp Presentation at 4:40pm on Day 2









Economic Performance of Mixed-Use Centres

Yaromir Steiner, ICSC head, 2004 keynote address

(abbreviated)



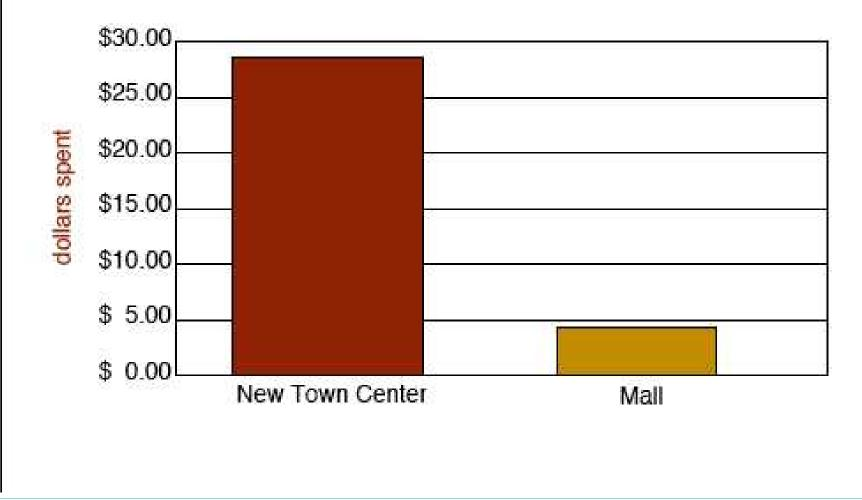
The Future of New Town Centers . . .

Well-merchandised and well-designed public spaces: Streets, squares and parks will become commercial, social and civic hubs.



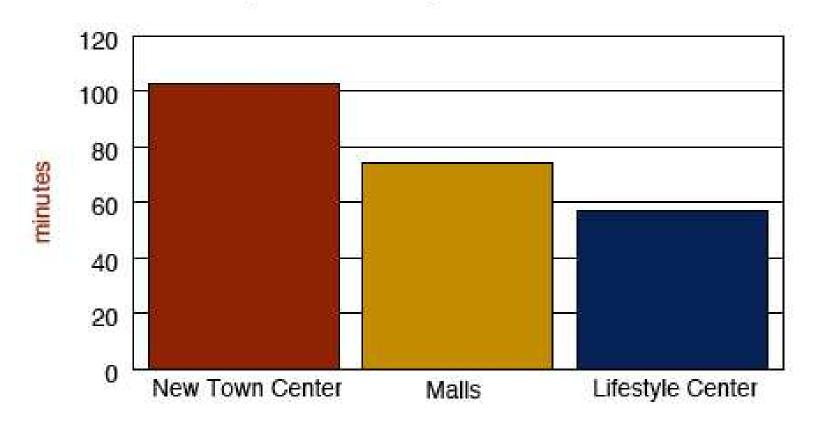
Result:

Food and drink expenditures are 5 times the average mall.



Result:

The average length of stay is 102 minutes compared to a mall average of 76 minutes and a Lifestyle Center average of 57 minutes.



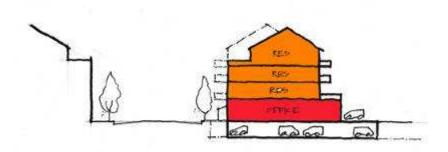


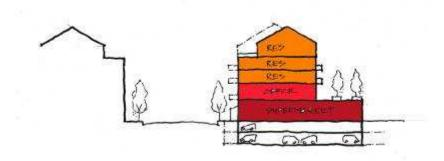
Visit us online: www.steiner.com

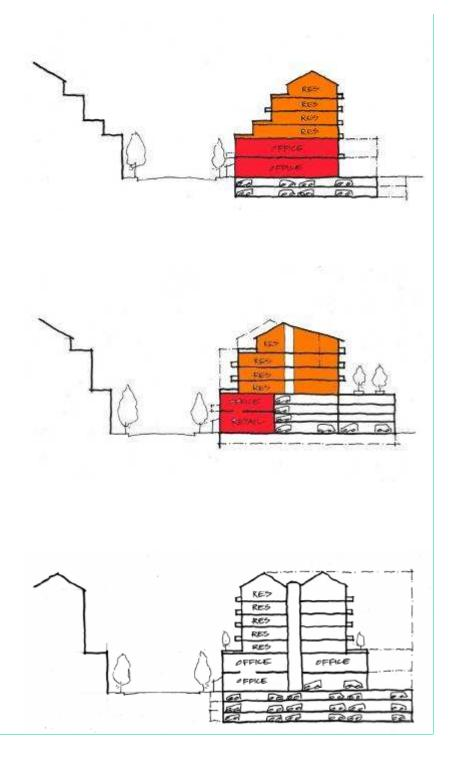


Choices of Parkikng, Mixeduse Building Forms and Characters





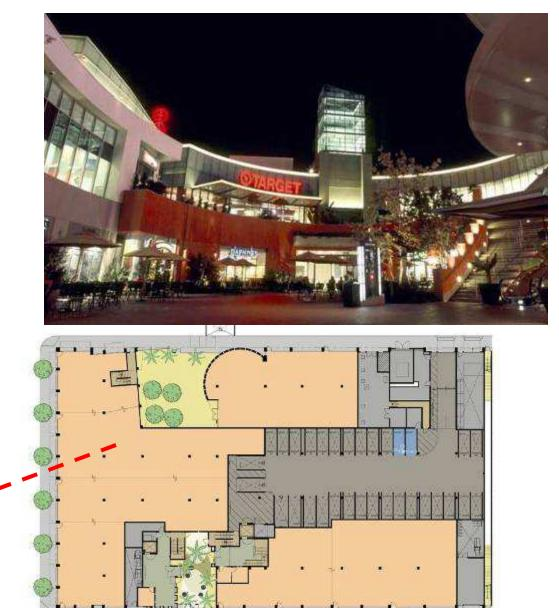




Integrating Big Boxes into Mixed-Use CBD Buildings








affordable apartments

"19% of all regional malls in the US are dead or dying"






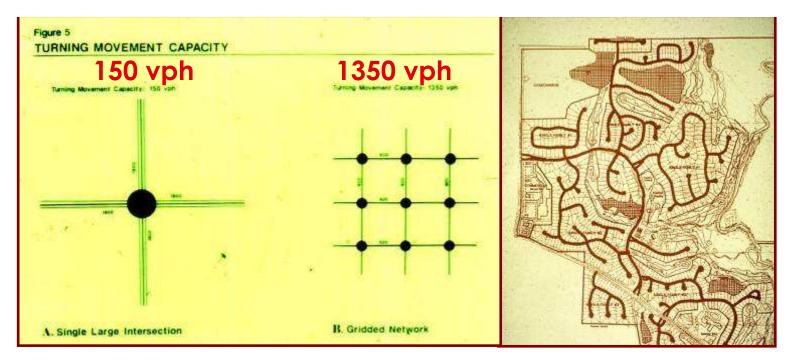
from failing shopping centers to great neighborhoods

A Study by Congress for New Urbanism and PriceWaterhouseCoopers A report by the Congress for the New Urbanism in cooperation with the United Stated Environmental Protection Agency

Movement Efficiency, Safety, Walkability, and Carbon Emissions



Thank you, Leunig



Congestion, Vehicle Km traveled, and Carbon Emissions




GREENHOUSE NEIGHBOURHOOD PROJECT


Results: Transport energy use emissions

Neighbourhood Type	CO ₂ emissions (tonnes/dwg/annum)	% reduction compared with Conventional
CONVENTIONAL	3.3	-
VICCODE	2.2	33%
TRADITIONAL	1.4	57%

Estimated annual transport related greenhouse emissions per dwelling (tonnes CO2)

Streetscape, vehicle speed, amenity and detailing





Contrasting forms - Arterial design





Divider arterial

Isolating Poor surveillance No business opportunity Boring pedestrian environment Fast-moving traffic Poor quality bus stop locations

Integrator arterial

Active frontage Public transport Trees Pedestrian-friendly Easy to cross Good passive surveillance Supportive of business



RESIDENTIAL STREET STREETSCAPE TRAFFIC SLOW POINTS

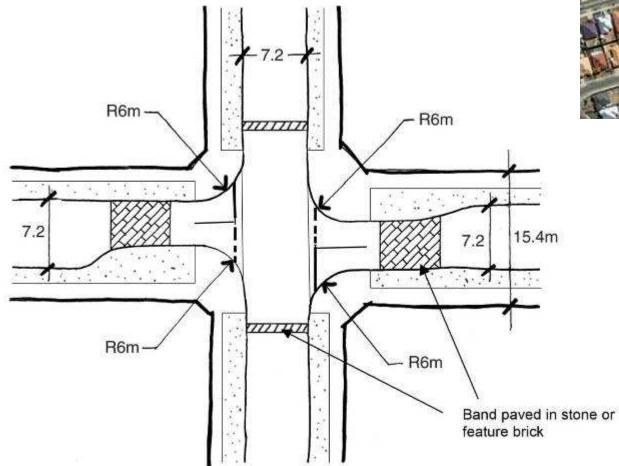
Sketch by Peter Richards, North Geelong Charrette, 1996

Traffic Calming

One-lane two-way bridge over creek, retains trees, avoids cost of bigger bridge, and slows traffic; yielding neighbours meet each other



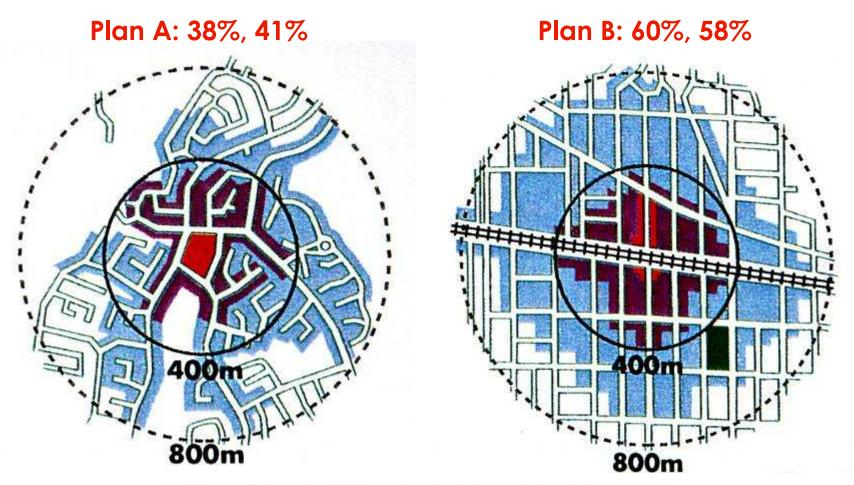
Access Street/Access Street Basic four-way intersection treatment, without roundabouts or lights required





Australian traffic authorities had virtually banned four way local intersections as considered highly dangerous. There is not a culture of four way stops in Oz, so this was a major battle.

Ped-Shed Mapping




The traditional neighbourhood design of Plan B is more effective and efficient in terms of capturing a larger land area, and a greater number of people within a 400m and 800m walking distance of the destination.

The street networks of New Urbanism designs deliver similar benefits over conventional suburban development. Urban Fabric, Physical Health and Social Well-being



Ecologically Sustainable Design Pty Ltd, Melbourne





Impacts of car dependence on Elderly, Youth and Caregivers (often mothers)



Obesity Relationships with Community Design, Physical Activity, and Time Spent in Cars

Lawrence D Frank, PhD, Martin A. Anderson, MA, Thomas L. Schmid, PhD 2004 American Journal of Preventative Medicine, Published by Elsevier, Inc

"Doubling the accessible land use mix within a 1 km radius of a household quadrupled the walking activity for that household."

Ecologically Sustainable Design Pty Ltd, Melbourne






The Public Realm, safety, interest and interaction





'Social Capital' civic engagement activities include:



- political, civic and religious participation,
- connections in the workplace,
- informal social connections,
- altruism, volunteerism and philanthropy,
- reciprocity, honesty and trust, and
- small groups, social movements and the Net.

"Community connectedness is not just about warm fuzzy tales of civic triumph. In measurable and well-documented ways, social capital makes an enormous difference in our lives...in child welfare and education; healthy and productive neighbourhoods; economic prosperity; health and happiness; and democratic citizenship and government performance. ...Social capital makes us smarter, healthier, safer, richer, and better able to govern a just and stable democracy." (p. 332).

Schools: Dealing with 3.5ha public schools White Box Rise Primary School for Wodonga, Vic (about 2ha)

Courtesy Annand Alcock Urban Design, Sydney





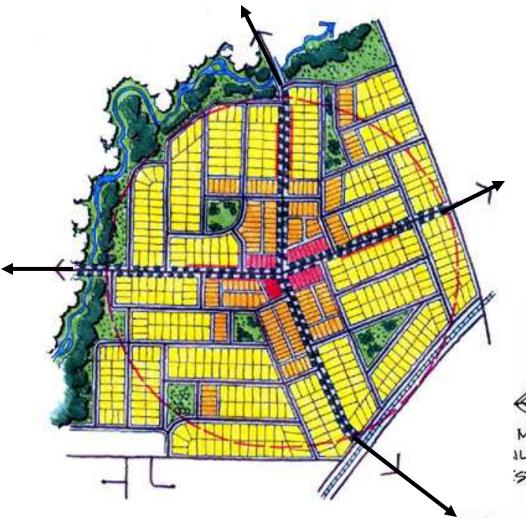
Town and Neighbourhood Structuring



Ecologically Sustainable Design Pty Ltd, Melbourne



The Basic Element of New Urbanism - A Walkable Neighbourhood

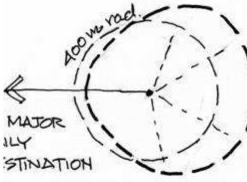


400m walkable radius

Urban Centre Location

- 1. Centrality
- 2. Destination
- 3. Movement Economy

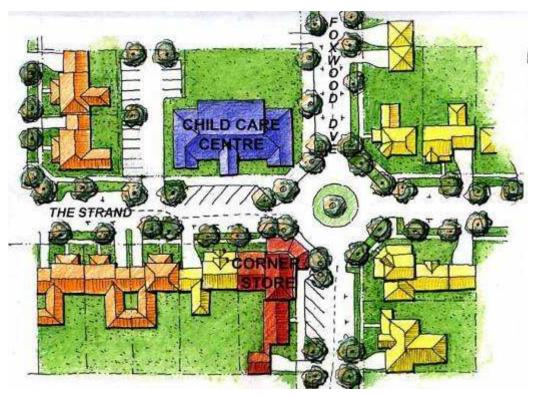
Movement Economy, 'to' and 'through' traffic, bus route, with at least 3000adt, serving 750-1000 dwellings.



EXTENDED CATCHMENT ON FAR SIDE OF MAJOR MOVEMENT DIRECTION

Neighbourhood Centre





Strand Neighbourhood Centre, Point Cook, western Melbourne Now constructed






Sketches by Peter Edgeley, Melbourne



TOWN AND NEIGHBOURHOOD STRUCTURE




Optimised Movement Network

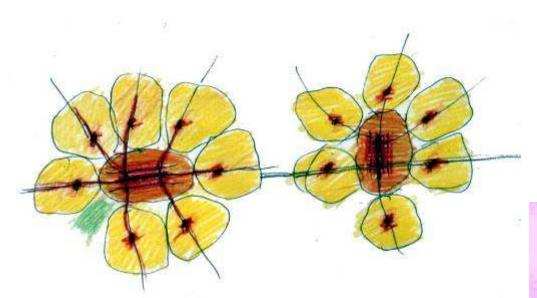
Compatibly mixing most land uses in close proximity

Protecting heritage & environmental assets

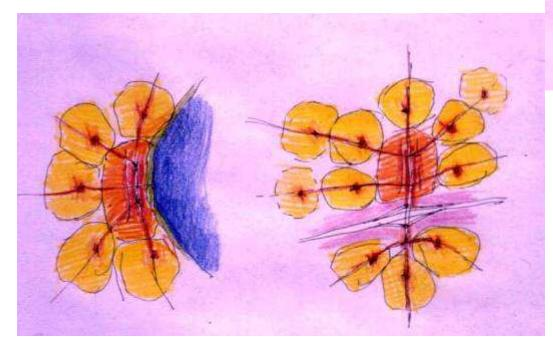
Providing for parklands

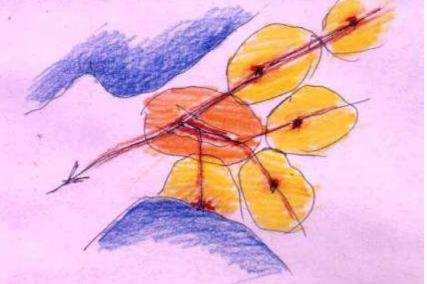
Solar lot orientation





Adapt to Contexts, and optimise 'Movement Economy'





Enquiry by Design Processes



Ecologically Sustainable Design Pty Ltd, Melbourne



Enquiry by Design Processes

"For every complex and difficult problem there is an easy solution, and it is wrong." ...H. L. Mencken

A solve-one-problem-at-a-time approach will only paint the the complex inter-dependent whole into a corner.

Interlocking problems usually require interlocking solutions.

Stakeholders are defacto clients.

Conventional 'Public Consultation' is often self-defeating.

Enquiry by Design

(this term generally covers the suite of processes)

Enquiry by Design is a transparent, stakeholder-collaborative, design-based process for resolving complex and controversial urban projects. Because the factors influencing urban development, sustainability and amenity are so inter-dependent, Enquiry by Design deals at the same time with all environmental, economic and social issues, and at all scales ranging from architecture to the sub-region.



This writing courtesy of ESD

Ecologically Sustainable Design Pty Ltd, Melbourne

Charrette (5 days usually)

Oriented for public, when project requires very significant citizen participation

Introductory Public Meeting includes Public Consultation, but only after an Introductory Presentation clarifying the whole project context and opportunities








On-site designing and consultation is common across all EBD's



Set up the design studio & Project Briefing Study & tour the site, Government Agencies Meeting/s



Days 3 - 4 usually Saturday & Sunday



Community and/or Stakeholder Consultation for Charrettes

Topical and/or area-specific meetings 'Open Studio' sessions for the public Meetings with landowners

Interim Design Review

Day 5

In-house Iterative Design Resolution iterative with Measuring of Outcomes, Preparation of Concluding Public Presentation, common to all EBD approaches





Concluding Meeting

(time afterwards for review, questions, revisions)

When Charrette, it's public. When other EBD's, this meeting may be for invited stakeholders only, depends on consultation needs of the project



Enquiry by Design

Enabling the Power of Reason to prevail.

More on this on Day 3



Ecologically Sustainable Design Pty Ltd, Melbourne



Optimising Urban Structure for Urban Centres, Movement and Public Transport

Perth's Northwest Growth Corridor Western Sydney Urban Land Release



Ecologically Sustainable Design Pty Ltd, Melbourne



Perth's Northwest Growth Corridor

In 1996, the right policies but the wrong planning...a rigorously-planned and cardependent 'sprawl' in ever-extending corridors - and an urgent need to change as existing road capacities are now predicted to fail.

The Jindalee Enquiry by Design Workshop opens the way to the Liveable Neighbourhoods Community Design Code, 1997



Perth's Northwest Corridor



Existing Sprawl Design for Jindalee Area

Jindalee Enquiry by Design Workshop, 1996 **Regional Scenarios**



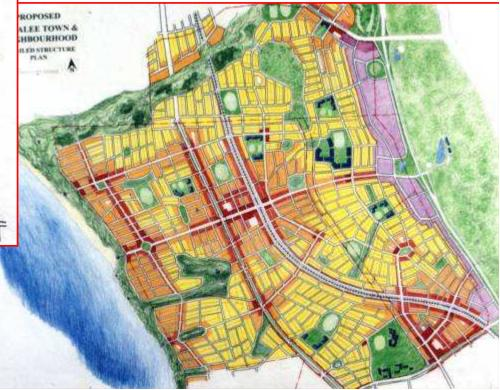
Scenario A Rail along Freeway, on edge of urban corridor. National Park to east.

Scenario B Rail part way into urban corridor, along Connelly Drive Scenario C preferred Rail in the centre of the urban corridor





Jindalee Town and Neighbourhood Structure, and Detailed Indicative Plan...now being implemented for Northern Growth Corridor of Perth, and the basis of WA Liveable Neighbourhoods Community Design Code

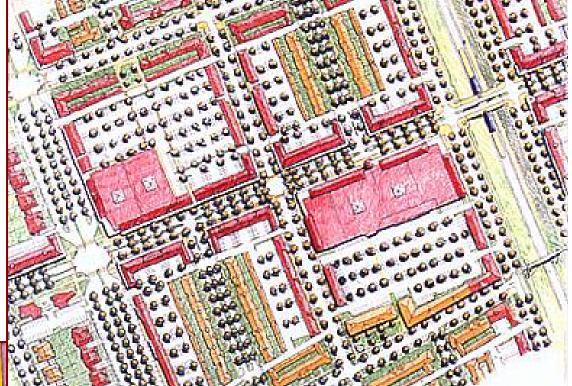


Indicative Design by ESD and Taylor Burrell Barnett



Main Street-based Mixed-Use Town Centre

Indicative Designs enabled State Steering Committee to conclude that this design approach would optimise the State's Sustainability Policies.

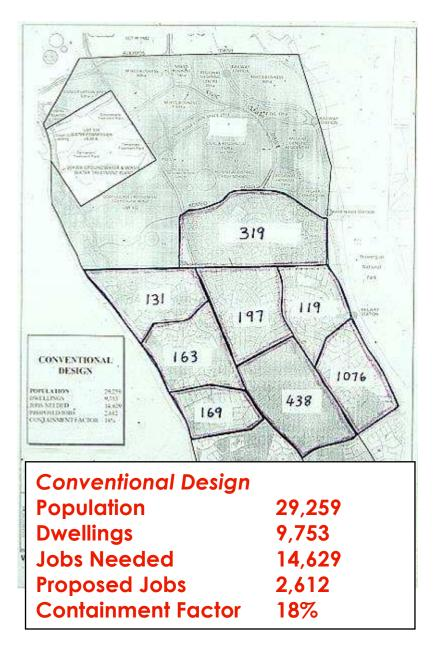


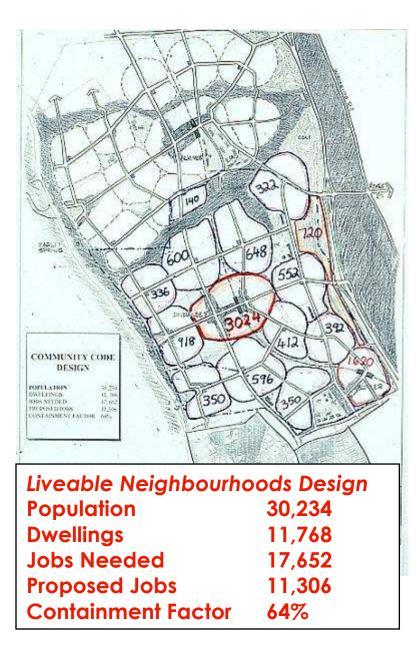
Indicative Design by ESD and Taylor Burrell Barnett





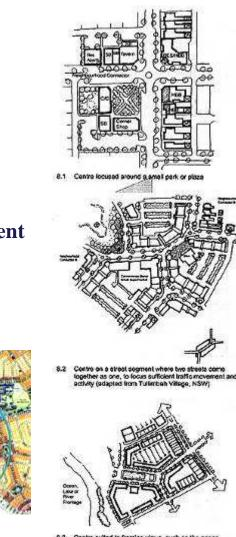
Jindalee - Comparing Employment





Liveable Neighbourhoods Code State-wide Code, WA

EDITION 3 **Code Design Elements** October 2004 E1. Community Design **Draft operational policy** E2. Movement Network Liveable Neighbourhoods E3. Lot Layout A Western Australian government sustainable cities initiative **E4.** Public Parkland E5. Urban Water Management E6. Utilities **E7.** Activity Centres & Employment E8. Schools For comment p www.wapc.wa.gov.au



8.3 Centre suited to framing views, such as the ocean (adapted from Jindee pretminary concept)

Figure 6: Typical larger neighbourhood centre layouts

CNU 2001 Charter Award winner

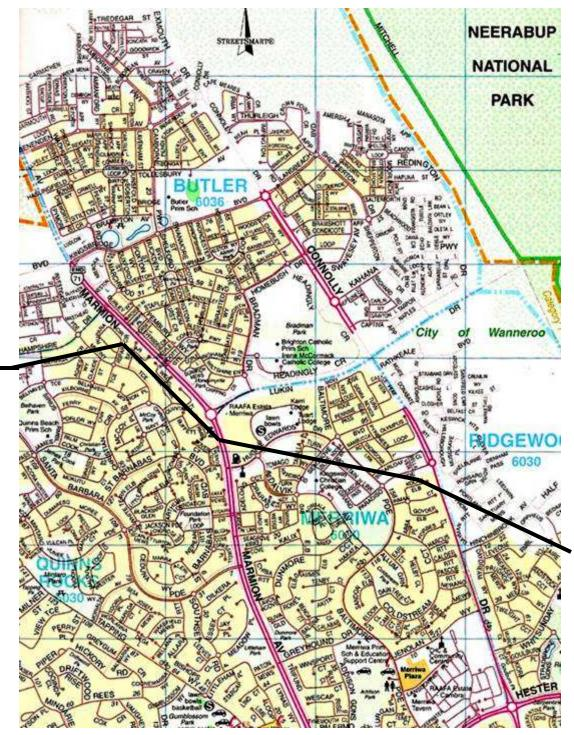
Street Networks

NEW URBANISM

Interconnected street networks, and development fronting arterials

SPRAWL

Curvilinear streets and cul de sacs, long street blocks, poorlyconnected for locals. back fences along arterials.



Western Sydney Urban Land Release





Western Sydney Urban Land Release

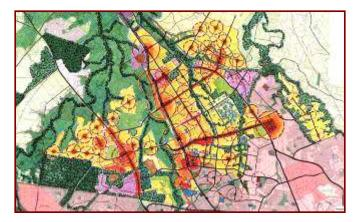
North W ENRITH Western Sydne LIVERPOO

State Government-led planning for two remaining large areas in Sydney basin.

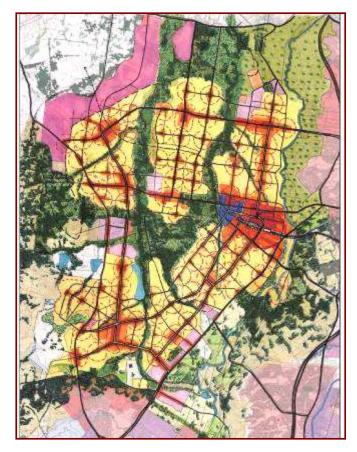
NSW DIPNR (Evan Jones) leads two

Growth Centres Commission established; \$7B infrastructure funding; mixed-use transit-supportive development must be delivered.

Balance between habitat preservation and efficient urban form.



CNU 2005 Charter Award



Township Catchments

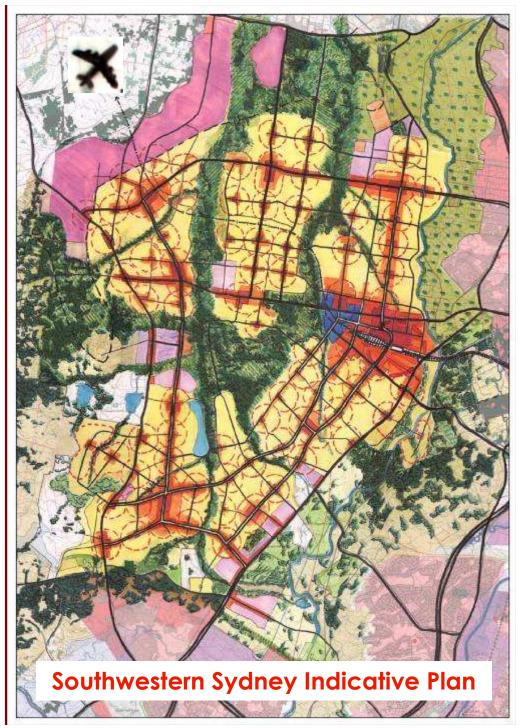
Complementary instead of Predatory Retail

Movement Network feeds every centre, including with public transport, and reduces big arterials



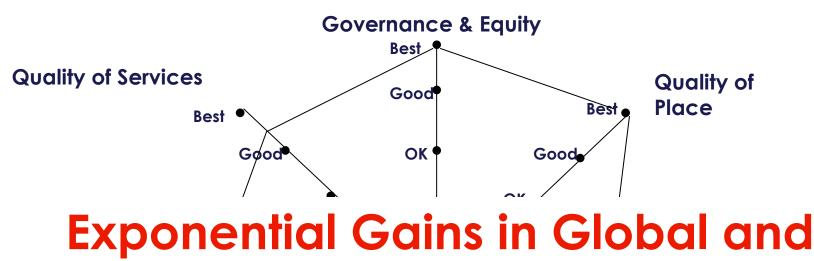


More from Stephanie Barker, Day 2, 11:10am



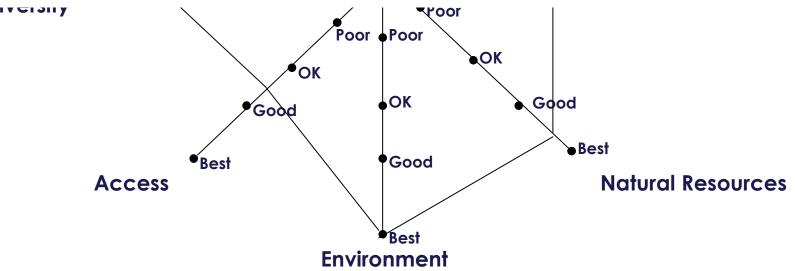
SUSTAINABILITY ASSESSMENT

by Professor Peter Newman, NSW Sustainability Commissioner





TVGIJIIY



Urban Centre Regeneration






Kogarah Town Centre, Southern Sydney

Major revitalisation of middle-ring town centre. Catalysed by redevelopment of a Council car park to a five-storey mixed use development focussed around a new town square. Leading design demonstration of energy and water efficiency. Born of an EBD.









Midland, WA 1997 Revitalisation Charrette • Enquiry by Design, 2007





Find Kieran Kinsella, Cath Blake-Powell and Brett Wood-Gush for more info.

Major Urban Infill Sites






Subiaco, Perth, WA More on SubiCentre from Andrew Howe, Day 2, 3:00pm

Former industrial. New station, and Rokeby Rd retail anchor. Extensive new commercial/office development, lots of terrace housing and some live-works. Redevelopment Authority.









Claisebrook Village East Perth, WA







Former contaminated industrial site. Done by a Redevelopment Agency. Now a major new mixed use inner urban community. Great urban art & public spaces.















Urban extension with proposed mixed use village centre in a rehabilitated farmland valley. Private development-led, with first stages under construction and selling. Quite dense for the urban fringe, with extensive use of rear lanes.

More info from Neville Fredericks, here for Days 1 and 2

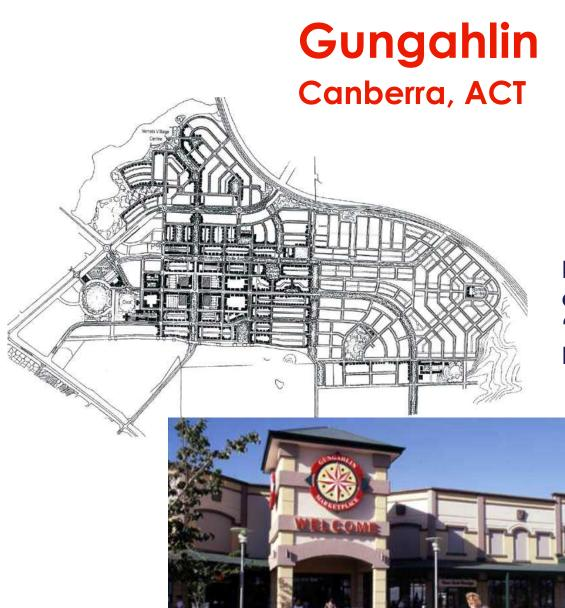




New Mixed Use Street-based Town Centres




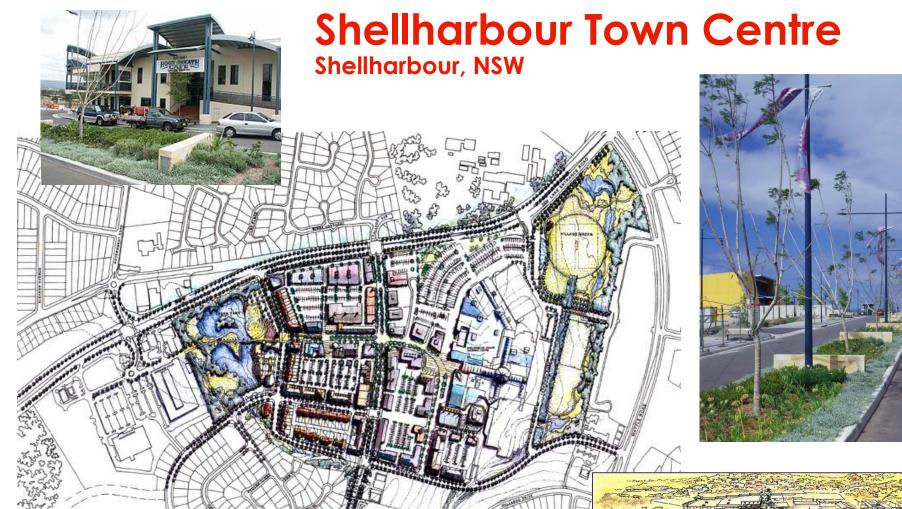






New street-based town centre, and new relatively-dense 'inner suburbs'. Led by ACT Development Authority.





Creating a street-based town centre for Shellharbour by linking up two distant retail stand-alone centres. Mixed uses are gradually being constructed along the new street. Cinemas and restaurants are completed. Pub constructed.



Market Performance

Seaside, Florida has appreciated at about 25%, almost annually since commencement in 1983.

"Demand for compact housing near transit likely to more than double by2025."

...Hidden in Plain Sight: Capturing the Demand for Housing near Transit, Shelley Poticha, <u>www.reconnectingamerica.org</u>

NU may start slowly, but gets better and better as the place matures; sprawl usually does the opposite.

"So far, New Urban projects weather downturn better. Product diversity, closeness to transit, and the appeal of urban living help offset the biggest housing decline in years." ...Rob Steuteville

"The fundadamentals of the demand side of the housing equation are undergoing radical, once-in-a-century change; family-oriented exurban houses in many markets may never regain their peak values." ...Tod Zimmerman, New Urban News, Volume 12, Oct/Nov, 2007

Climate Change and Peak Oil = Tipping Point

At least 30% of Global emissions due to transport, about 30% buildings



Melting glaciers will dominate sea-level rise ice melt from smaller sources will be the main contributors to sea-level rise this century, not the larger ice sheets of Antarctica and Greenland Breaking News - 19 July 2007

Photo courtesy of Jim Kunstler, author of The Long Emergency


"Oil at \$150-200USD/barrell by end of this year"

Jim Buckee, just retired President/CEO of \$25-billion Talisman Energy of Canada, as spoken on ABC radio, 29/1/08

Carbon is not the sole objective; New Urbanism can and should also deliver Community Health and Well-Being, Urban Amenity, and Beauty! We need a completely integrated global response <u>to all issues</u>, involving all governments and stakeholders; all businesses, industries, researchers and educators; and all aspects of urban design at all scales. All alliances must join now for this historic Tipping Point.

How is Queensland leading this?

And, we're nowhere near being heard yet...how do we spread the word and leverage our momentum? How do we learn to lead better?



2008 NATIONAL CONGRESS OF THE AUSTRALIAN COUNCIL FOR NEW URBANISM

6th - 9th February, 2008